SITES OF MERIT IN ICELAND - VARDA

Mission for Ministry of Industries and Innovation, Department of Tourism

Mission Final Report – Graphic Documents Volume 2D / GULLFOSS

November 2021

Anne Vourc'h, Advisor to Grands Sites de France Network, Head of Mission Alain Freytet, Landscape Architect Advisor to Grands Sites de France Network Yoann Bit-Monnot, Landscape Architect, Assistant

In cooperation with



CONTENT OF THE FINAL REPORT

VOLUME 1 Synthesis of recommendations for Sites of Merit approach

Context, objectives of the mission and programme		Schemes)
		2A Introdu
Propo	osal for an innovative approach Natural & cultural sites and Sustainable development Sites of Merit Commitments	2B Jokulsa
Tasti	na tha Cranda Citae da France anna an and an thadalam in Isaland	2C Geysir
restir	ng the Grands Sites de France approach and methodology in Iceland A method based on the recognition and experience of the values of the site The key points of the method	2D Gullfoss
	The interest of the exercise Translating these elements into action: the Landscape Intention Scheme	2E Thingve
Reco	mmendations for translating the Sites of Merit commitments to each site The vision, the principles for action in the sites The working method at each Site of Merit Site development	
Recommendations for national policy steering Steering and governance at national level Position of the 4 test sites in relation to the Sites of Merit commitments The labelling process		
	What types of sites should be involved in the Site of Merit Policy ? Involvement of private partners and private owners of the sites	Note 1: Ir
	Local governance of projects Involve architects, landscapers and contractors	Note 2: Ir
	Create a site managers network	Note 3: A
		-

Conclusion

Annexes: List of documents transmitted to MII, Programm, List of Participants

VOLUME 2 Graphic Documents (drawings, photos, Landcape Intention

uction

arlon

S

ellir

n Volume 1, numbers in brackets refer to Volume 2 slides.

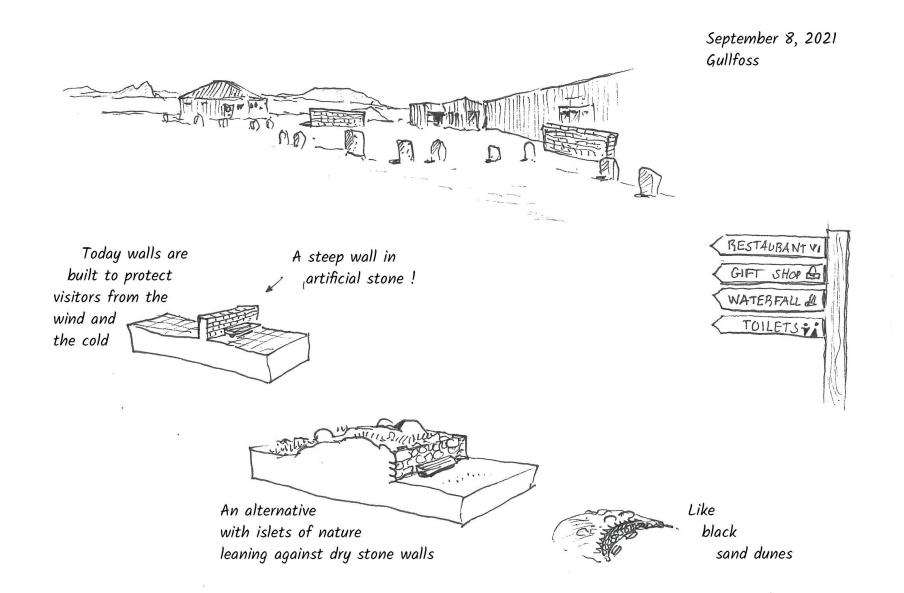
n this document, "Sites of Merit" and "Varda" are used interchangeably.

Il drawings, maps and LIS are by Alain Freytet.


September 8, 2021 Gullfoss

Current section Rough and direct contact with the road The asphalt is overflowing, the parking lot is expansive. It was created on Autocad. "Autocad kills creativity" says Svavar the owner of the restaurant / shop, it is to be reworked and expanded. Section of the project parking in road

pockets separated by tundra

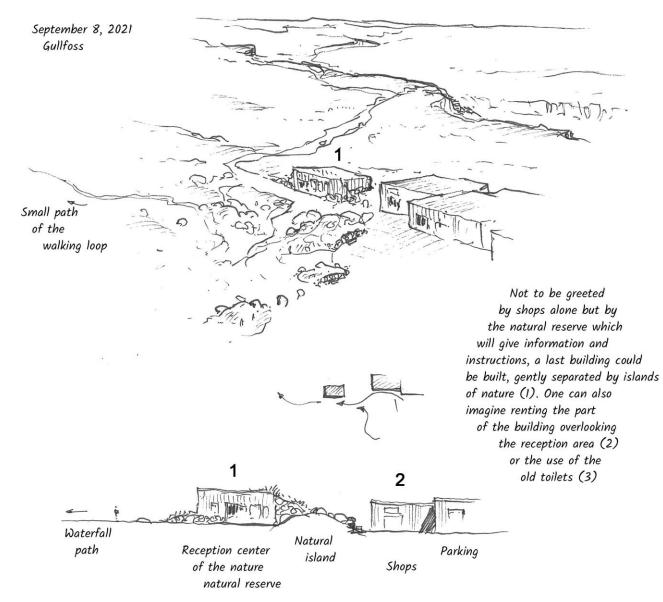


"Restaurant, gift shop, waterfall, toilets" on the same level... is this a major Icelandic site or a motorway service area?!!






Discussion with the owner of the restaurant: the power of expression by the sketch which allows easy understanding of each other



Three options for Gullfoss Interpretation Center

September 8, 2021 Gullfoss



Three options for Gullfoss Interpretation Center




The new developments, well designed, with quality and sobriety. High number of visitors, wide concrete path.





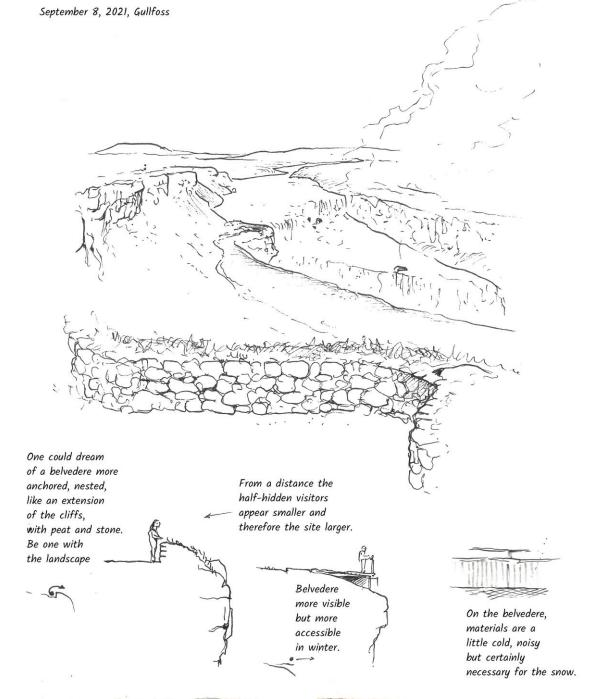
Suggestion for the base of the building with a simple and elegant design, which is simple but reduces its impact considerably Anne Vourc'h, Alain Freytet, Yoann Bit-Monnot, Assistance Mission for the Sites of Merit in Iceland Project, 2021 September 8, 2021 Gullfoss








Anne Vourc'h, Alain Freytet, Yoann Bit-Monnot, Assistance Mission for the Sites of Merit in Iceland Project, 2021



Anne Vourc'h, Alain Freytet, Yoann Bit-Monnot, Assistance Mission for the Sites of Merit in Iceland Project, 2021



The beautiful, winding natural path leading to the waterfall



The presence of the rock, which is very important for the visitor experience and reminds us that we are in a powerful site and that we must be careful. Do not cover it with a platform, but improve access by carving some steps into the rock.



The experience of the waterfall is lived fully on the platform of wild stones. The uncomfortable slab floor, the spray, the muffled sound of the waterfall make other senses work than sight. This little adventure will be remembered much more by visitors than the hundredth photo taken at the foot of the bus. "The effort and the fatigue act on the emotions like the fixer on the photographic print" Julien Gracq

To keep all the power of the place and not to distort by not very useful installations, it would be enough to carve steps in the mass of the stone taking advantage of the cracks.



Anne Vourc'h, Alain Freytet, Yoann Bit-Monnot, Assistance Mission for the Sites of Merit in Iceland Project, 2021

not like installations that are too heavy

Gullfoss

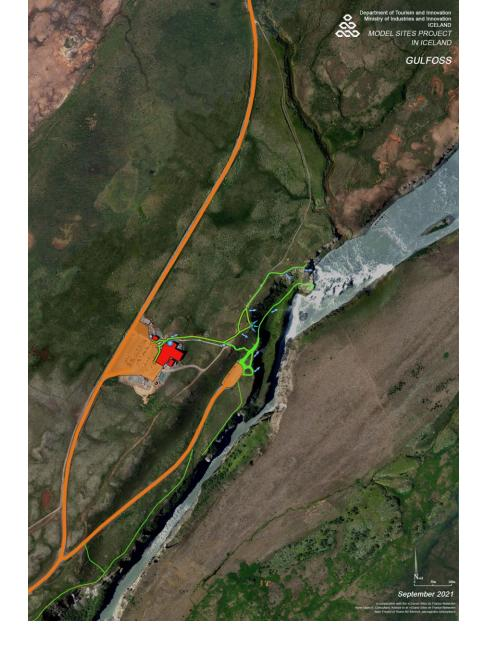
1. Concentrate the parking in one place, before the reception point by freeing the edges of the waterfall from the car. Beyond the access to the belvedere, propose different loops of walks which enlarge the scope of the site

2. Design the entrance to the natural site with care, with a presence and a message of the E.A. which is not commercial

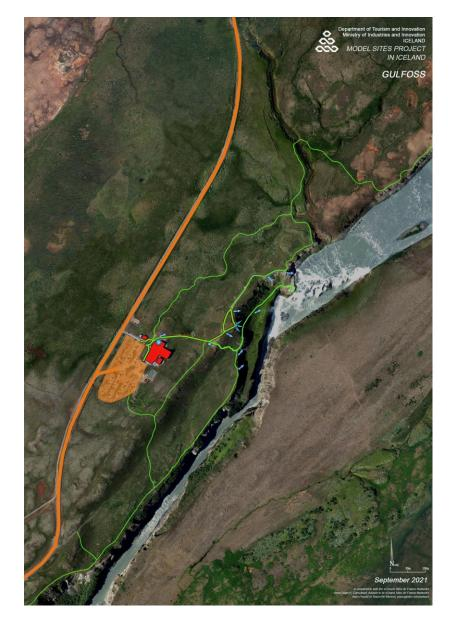
3. Create a gradient of accessibility with the belvedere loop (concrete floor), very accessible for general public, with comfortable paths leading to large viewpoints ; then narrower paths ...

4. Keep in direct contact with the elements: stone, water, wind and not to break it by overly sophisticated arrangements. Use local natural materials: Stone, plants from the tundra

The basis of the project for Gullfoss, in 4 key points.



As today, 2021



As it could be with the destruction of the lower car park, the requalification of the upper car park, and the creation of trail loops.



As today, 2021, the very well preserved landscape viewed from the entrance of the site of Gullfoss.



Simulation: Paying attention to the development of the left bank: how to control possible construction projects and ensure that they do not compromise the high quality of the landscape that is so important for the beauty of Gullfoss and the visitor experience?

Anne Vourc'h, Alain Freytet, Yoann Bit-Monnot, Assistance Mission for the Sites of Merit in Iceland Project, 2021