Mapping Europe's Last Wilderness

DR STEVE CARVER

DIRECTOR, WILDLAND RESEARCH INSTITUTE, UNIVERSITY OF LEEDS



Wilderness definition

- IUCN Cat1b Wilderness Areas:
 - Usually large unmodified or slightly modified areas, retaining their natural character and influence, without permanent or significant human habitation, protected and managed to preserve their natural condition



Wilderness Protected Areas:

Management guidelines for IUCN Category 1b protected areas

Prepared by the IUCN WCPA Wilderness Specialist Group Sarah A. Casson, Vance G. Martin, Alan Watson, Angle Stringer, and Cyril F. Kormos, Volume Editors

Authors: Sarah A. Casson, Vance G. Martin, Alan Watson, Angie Stringer, Cyril F. Kormos, Harvey Locke, Sonali Ghosh, Steve Carver, Torn McDonald, Sharon Shay Sloan, Ilarion Merculieff, John Hendee, Chad Dawson, Susan Moore, David Newsome, Steve McCool, Roger Semler, Steven Martin, Robert Dvorak, Chris Armatas, Ralph Swain, Brad Barr, David Krause, Nicole Whittington-Evans, Lawrence S. Hamilton, Joel Holtrop, James Tricker, Peter Landres, Elizabeth Mejicano, Trimble Gilbert, Toby Ackroyd, Barbara Zimmerman and Jim Thomas



Best Practice Protected Area Guidelines Series No. 25









European wilderness

 2013 EU Guidelines on Wilderness in Natura 2000

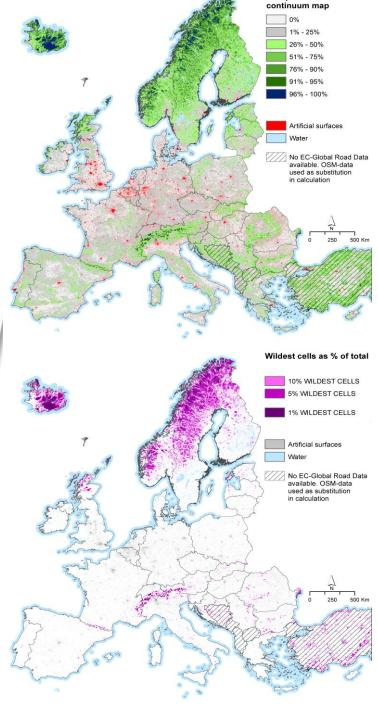
"A wilderness is an area governed by natural processes. It is composed of native habitats and species, and large enough for the effective ecological functioning of natural processes. It is unmodified or only slightly modified and without intrusive or extractive human activity, settlements, infrastructure or visual disturbance."



Mapping Europe's wilderness?

- 2013 EU Wilderness Register
- Wilderness Quality Index (WQI)
 - CORINE land cover and Potential Natural
 Vegetation (PNV) + FAO Grazing intensity
 - Remoteness from settlements
 - Remoteness from mechanised access
 - Continuous data mapping
 - High latitude and/or altitude

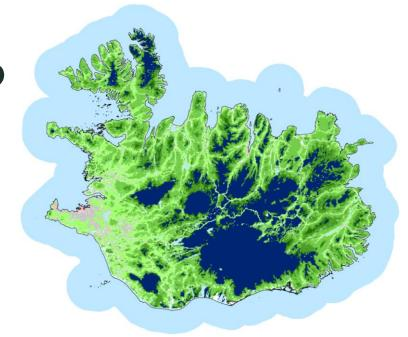


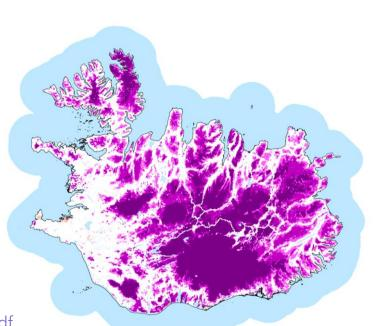


European wilderness

Europe's last wilderness?

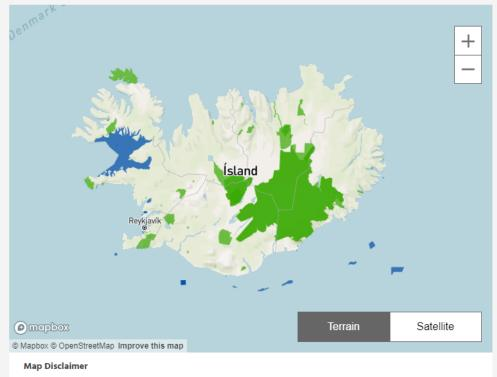
- 43% of Europe's top 1% wildest areas are found in Iceland
 - Significant figure (and responsibility)
 - Important that it is adequately protected
 - Threats:
 - Renewable energy (geothermal, hydro and wind)
 - 4x4 tourism












The designations employed and the presentation of material on this map do not imply the expression of any opinion whatsoever on the part of the Secretariat of the United Nations concerning the legal status of any country, territory, city or area or of its authorities, or concerning the delimitation of its frontiers or boundaries.

Terrestrial protected area coverage



19.9%

Coverage

20,354km²

Land area covered

102,302km²

Total land area

PAME

With management effectiveness evaluations

661km²

Areas assessed

Marine protected area Coverage

0.42% Coverage

3,170km²

Marine and coastal area covered

752,784km²

Total marine and coastal area

PAME

With management effectiveness evaluations

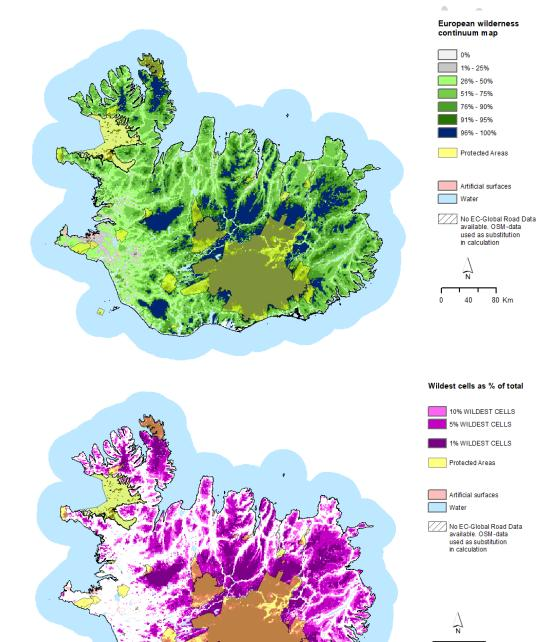
32km²

Areas assessed



Protecting wilderness

- Map it or lose it!
 - De facto versus De Jure wilderness
 - Large areas of Iceland's wilderness remain without designation or protected area status
 - Ice caps and central Highlands
 - Other areas (e.g. Drangar Peninsula, Tröllaskagi, Vatnaleiðin, Smjörfjöll, Skeiðarársandur, Búrfellsheiði etc.)



Legal Framework

- Nature Conservation Act no. 60/2013
 - **Preparatory work** refers to the international <u>IUCN Category Ib</u> definition of wilderness
 - Article 3 (e) Wilderness conservation one of the main conservation objectives
 - **Article 5 (19)** Legal definition: An area within uninhabited land at least in principle <u>25 km</u>² in size or in such a way that <u>solitude and nature</u> can be enjoyed there <u>without interruption by structures or motorized traffic</u> and in principle at least <u>5 km</u> <u>away from structures and other technical traces</u>, such as power lines, power plants, reservoirs and built roads.
 - Article 73 (a) as added by Amendment Act in February 2021. The Minister may issue a regulation on the <u>mapping of wilderness</u>. The regulation shall, among other things, <u>stipulate the criteria and assumptions on which the mapping is based</u>.
 Preparatory work: mapping shall be based on <u>internationally recognised criteria</u>. Reference to the Article 46 designation category, referring to <u>IUCN Category Ib</u>
 - **Temporary provision**, added by Amendment Act in February 2021, establishes the <u>legal obligation to map</u> all wilderness areas across Iceland <u>by 1 June 2023</u>
 - Article 46 The formal <u>designation</u> of a defined wilderness area for protection, adopted by the Minister
- Planning Act National Planning Strategy 2015-2026 adopted 2016
 - Recently proposed revision of Landsskipulagsstefna 2015-2026, proposing <u>criteria for mapping</u> wilderness across Iceland

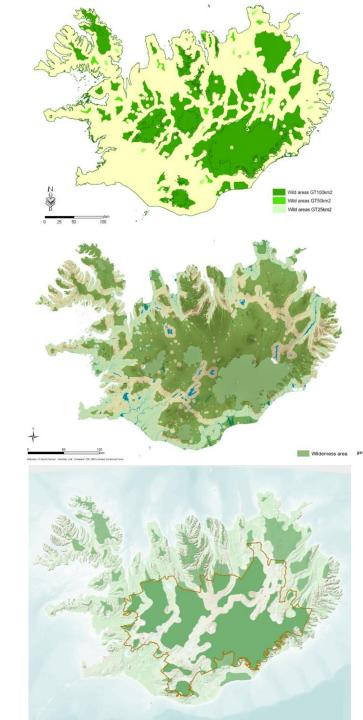
Mapping projects in Iceland

- Current post 2013 Act mapping projects
 - Ólafsdóttir, R. et al 2016. Purism scale approach for wilderness mapping in Iceland.

http://ndl.ethernet.edu.et/bitstream/123456789/77673/1/Stephen%20J.%20Carver.pdf#page=172

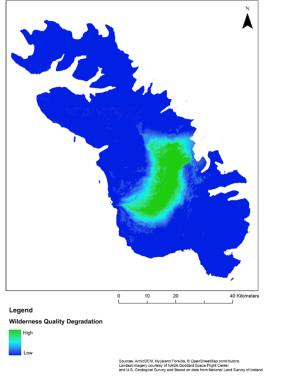
- Árnason, Þ. et al 2017 and 2020. Kortlagning víðerna á miðhálendi Íslands: Tillögur að nýrri aðferðafræði. Proposals.
 - https://www.landsskipulag.is/media/pdf-skjol/OstmanArnason2020_KortlagningViderna_WEB.pdf
- Icelandic Institute of Natural History 2018 Geoportal, hypothetic wilderness map. *Unfinished*.

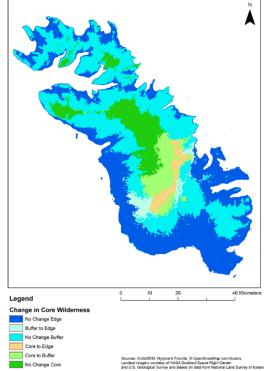
https://iinh.maps.arcgis.com/apps/webappviewer/index.html?id=f843cb215b1244778856859d4911373e



Our mapping projects

- Current mapping projects based on international definitions
 - Hvalá (ÓFEIG náttúruvernd)
 - Drangar Peninsula
 - Hvalávirkjun Hydro power plant
 - Scottish mapping methods
 - "Before and after" modelling
 - Predict spatial impacts on wilderness quality

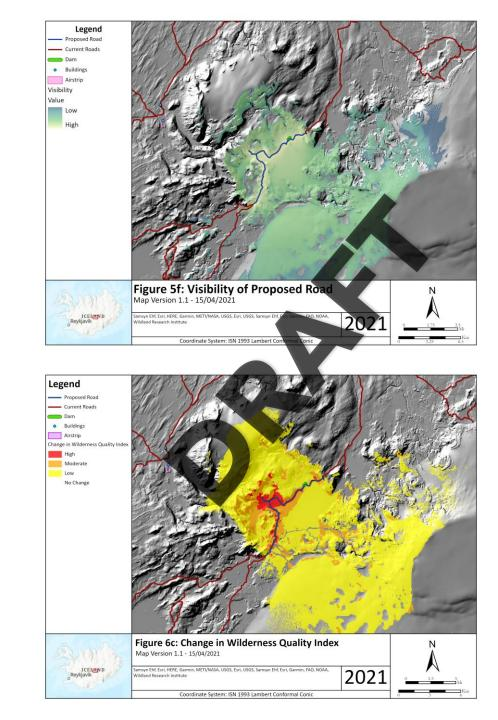






Our mapping projects

- Current mapping projects based on international definitions
 - Hvalá (ÓFEIG náttúruvernd)
 - Vonarskarð (Skrauti)
 - Vatnajökull National Park
 - Model impact from 4x4 track
 - Impacts on remoteness and visual impact



Our mapping projects

- Current mapping projects based on international definitions
 - Hvalá (ÓFEIG)
 - Vonarskarð (Skrauti)
 - Þjórsárver/Hofsjökull (Other NGO)
 - Pink Footed Goose breeding area
 - Potential designated wilderness
 - Map wilderness quality and character
 - Define wilderness boundaries



Concluding remarks

- Iceland's responsibility to protect remaining wilderness areas across the island (not just the central Highlands)
- Wilderness is best mapped using continuous/fuzzy definitions
- Bill of Law (Feb 2021) and amendments to Nature
 Conservation Act no. 60/2013 make mapping <u>mandatory</u>
 but also present <u>opportunity to supplement</u> definition,
 assumptions and mapping criteria with reference to IUCN
 Cat1b and EU wilderness guidelines

